U-Pb zircon age of Ordovician magmatism in the Albera Massif (Eastern Pyrenees)

M. LIESA |1||*| J. CARRERAS |2| P. CASTIÑEIRAS |3| J.M. CASAS |4| M. NAVIDAD |3| M. VILÀ |5|

11 Departament de Geoquímica, Petrologia i Prospecció Geològica, Facultat de Geologia, Universitat de Barcelona (UB) Martí i Franquès s/n, 08028 Barcelona, Spain. E-mail: mliesa@ub.edu

Departament de Geologia, Facultat de Ciències, Universitat Autònoma de Barcelona (UAB)
 08193 Bellaterra (Cerdanyola del Vallès), Spain. E-mail: Jordi.Carreras@uab.cat

 I31
 Departamento de Petrología y Geoquímica-Instituto de Geología Económica (UCM-CSIC), Facultad de Ciencias Geológicas, Universidad Complutense

28040 Madrid, Spain. Castiñeiras E-mail: castigar@geo.ucm.es Navidad E-mail: navidad@geo.ucm.es

14 Departament de Geodinàmica i Geofísica - Institut de Recerca GEOMODELS, Facultat de Geologia, Universitat de Barcelona (UB) Martí i Franquès s/n, 08028 Barcelona, Spain. E-mail: casas@ub.edu

> 5 **Institut Geològic de Catalunya** Balmes, 209-211, 08006 Barcelona, Spain. E-mail: mvila@igc.cat

* Corresponding author

— | A B S T R A C T |—

New geochronological data from the Albera Massif confirm the presence of an Early – Mid Ordovician igneous event (472 - 465Ma) recorded in the pre-Variscan rocks of the Pyrenees. This event resulted in the emplacement of a large granitic body in the lower part of the pre-Upper Ordovician metasedimentary succession and in the intrusion of a series of metric sized dykes in the middle and upper parts of it. The two types of igneous rocks were gneissified during subsequent Variscan deformation. The geochronological data confirm the occurrence of the gneiss as having derived from an Ordovician intrusive sheet, as in other Pyrenean massifs. The dykes are considered to be the subvolcanic equivalent of the intrusive sheet. The data also provide insight into the age of the metasedimentary series of the massif and enable us to correlate the dated rocks with other gneissic and subvolcanic bodies of the Variscan massifs of the Pyrenees and Iberia.

KEYWORDS | Pre-Variscan. Early-Mid Ordovician magmatism. SHRIMP geochronology. U-Pb zircon dating. Eastern Pyrenees.

INTRODUCTION

The origin and significance of the large gneissic bodies that crop out at the core of metamorphic massifs in the Pyrenees has long been a subject of debate. Initial studies conclude that large granitic orthogneisses represent a Cadomian basement overlain by a lower Paleozoic cover (Autran et al., 1966; Autran and Guitard, 1969; Guitard, 1970; Vitrac-Michard and Allègre, 1975). In contrast, pioneering geochronological work suggests an Ordovician age for the protoliths of the orthogneisses (Jäger and Zwart, 1968; Majoor, 1988). Although some works based on structural field data, (Sebastián et al., 1982; Liesa, 1988; Vilà, 2003) have challenged the basement - cover interpretation, recent geochronological data have provided evidence contradicting this interpretation. These studies conclude that an Early - Mid Ordovician magmatic event (477-467Ma) gave rise to the protoliths of the Canigó, Roc de Frausa and Aston - Hospitalet gneisses (Cocherie et al., 2005; Castiñeiras et al., 2008a and Denele et al., 2009, respectively). The absence of a Cadomian granitic basement and the presence of an Ordovician magmatism in the Pyrenees is comparable to the one described in other areas of northern Gondwana (Pin and Marini, 1993; Valverde-Vaquero and Dunning, 2000) and have been extensively discussed (e.g. Barbey et al., 2001; Deloule et al., 2002; Laumonier et al., 2004; Cocherie et al., 2005; Castiñeiras et al., 2008a).

In this scenario, the Albera massif played a prominent role, given that the basement-cover model was defined in this massif (Autran et al., 1966). This model was subsequently applied to other gneissic cored massifs of the Pyrenees (Guitard, 1970). However, no geochronological data on the Albera gneiss has been available to date. In this work, we present new geochronological data that furnish evidence of a well defined Early – Mid Ordovician magmatic event in this massif. The significance of the event is discussed and compared to other gneissic bodies of the Variscan massifs of the Pyrenees and the Iberian realm.

GEOLOGICAL SETTING

The Albera massif is located at the easternmost end of the Pyrenees where Variscan basement rocks crop out extensively (Fig. 1). It presents a half dome structure resulting from a set of E-W trending Neogene normal faults that cross cut the central part of the massif. The faults also account for the cropping out of the lowermost rocks (Figs. 1, 2). To the west, the massif is bounded by La Jonquera fault; to the south, the Valleta Fault marks the boundary between the low-grade metamorphic rocks of the Albera massif and the medium to high-grade rocks of the Cap de Creus massif (Fig. 2). Three main lithological units can be distinguished: i) a pre-Upper Ordovician metasedimentary sequence including acidic

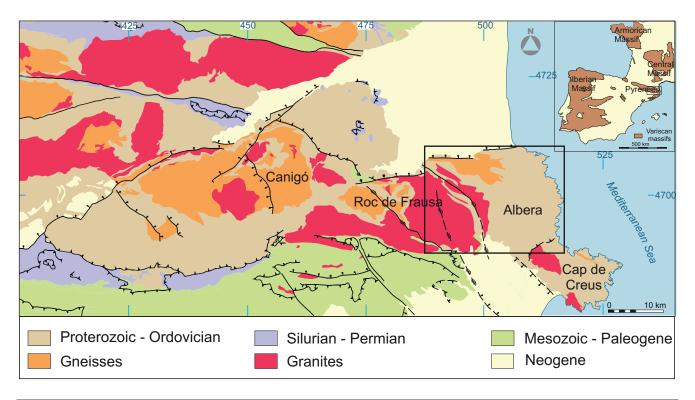


FIGURE 1 | Geological sketch-map of the Variscan basement of the Eastern Pyrenees and location of the Albera massif.

metaigneous rocks, ii) a large orthogneiss body, and iii) Variscan plutonic rocks, mainly granitoids.

The pre-Upper Ordovician metasedimentary sequence is divided into a Lower Series and an Upper Series separated by a characteristic layer of black metapelites that constitutes the top of the Lower Series (Fig. 2) (Cirés et al., 1994; Vilà et al., 2005, 2007). The Lower series is composed of alternating layers of metagreywackes and metapelites with abundant centimetric discontinuous layers of white plagioamphibolic rocks. Discontinuous layers of metabasites, calc-silicate rocks, quartzites and marbles crop out throughout the whole Lower series. The Albera orthogneiss constitutes the main interlayered unit in the Lower series which is up to 500m thick. The series below the orthogneiss is migmatitic with alternating leucosomes, mesosomes and melanosomes. Plagioamphibolic and metasedimentary layers are also present. These characteristic layers and the abundance of pelitic minerals in the migmatites enable us not only to relate the two series but also to term these migmatites paragneisses after Autran et al. (1966). Towards the upper stratigraphic levels, the metasediments become gradually darker and more pelitic until they form a continuous unit of black

metapelites known as the Black Series. The black metapelites are interbedded with white quartzites and blue-grey marble beds. The Upper Series is formed by alternating layers of metapelites and metapsammites with thin microconglomerate (2m thick), marble and black metapelite intercalations (Cirés et al., 1994; Laumonier et al., 1996; Vilà et al., 2005, 2007). Acidic metaigneous rocks form discontinuous bodies cross cutting the Upper Series and the Black Series. They correspond to gneissified subvolcanic dykes and sills or discontinuous lense–shaped layers of lava flows and volcaniclastic tuffs. They contain quartz and feldspar porphyroclasts in a finer grained matrix and their composition corresponds to that of peraluminous leucogranites and granites (Vilà, 2003). In this paper they will be termed rhyolithic metaporphyries.

The age of the sequence remains to be resolved because of its azoic character, although a Cambro-Ordovician (pre-Caradocian) age has been suggested (Fontboté, 1949; Cavet, 1957). A Mid/Late Cambrian age (Laumonier, 1988; Perejón, et al., 1994) or a Late Cambrian/Early Ordovician (Guitard et al., 1998) has been proposed for its upper part. Recent radiometric dating of interlayered metatuffs in neighbouring massifs (Cap de Creus, Roc de Frausa and

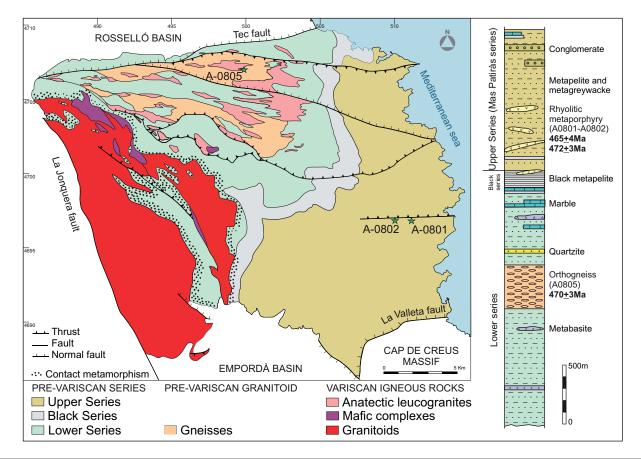


FIGURE 2 Geological sketch-map and synthetic stratigraphic column of the Albera Massif with location of the samples (the coordinates of the sites are in Table 1).

Canigó massifs) has yielded a Late Neoproterozoic-Early Cambrian age (580-540Ma) for the lower part of the succession (Cocherie et al., 2005; Castiñeiras et al., 2008a). Lithological similarities of the Cap de Creus and Albera sequences allow us to correlate the series, which suggests a Late Neoproterozoic-Early Cambrian age for the Lower series of the Albera Massif though no pre-Variscan interlayered igneous rocks of the Albera massif have been dated so far.

The Albera orthogneiss is formed by K-feldspar porphyroclasts surrounded by a matrix rich in quartz, feldspar and biotite. It is derived from a large pre-Variscan sheet-shaped granitoid intrusion. Guitard (1970) considered this gneiss to be equivalent to the G2 Canigó gneiss on the basis of its mineralogy and texture. According to Vilà (2003), it is derived from a peraluminous granodiorite.

Variscan intrusives are represented by three main groups of rocks: an anatectic leucogranite, a composite intrusion, namely the Sant Llorenç - La Jonquera batholith and El Castellar leucogranite. The anatectic leucogranite is formed by peraluminous dykes and stocks emplaced at the deepest outcropping tectonic levels in the anatectic and perianatectic domains (Autran et al., 1970; Vilà, 2003). It intruded synchronously with the main tectonic phase and regional metamorphism. The Sant Llorenç - La Jonquera intrusion is a sheet-shaped body made up of calc-alkaline granodiorites, tonalites and granites with associated small mafic complexes composed of diorite-gabbro stocks and ultramafic rocks, and leucogranite dykes (Autran et al., 1970; Cocherie, 1985; Liesa and Carreras, 1989). The more mafic rocks are emplaced at lower structural levels in highgrade metamorphic domains whereas the acidic rocks, which form the top of the pluton, are intruded at higher structural levels in low-grade metamorphic domains. The Sant Llorence - La Jonquera and the mafic complexes develop a contact metamorphic aureole overprinting the main foliation but show a fabric that is related to a later folding phase.

The El Castellar leucogranite forms a small elongated pluton intruded into the metasediments close to the La Jonquera plutonic complex. It represents one of the peripheral intrusions (Debon et al., 1995) of the La Jonquera complex and it is peraluminous and heterogeneous with numerous metasedimentary enclaves and pegmatite dykes (Vilà, 2003; Vilà et al., 2005).

SHRIMP U-Pb ZIRCON GEOCHRONOLOGY

Sample and zircon description

The samples collected for U-Pb zircon analysis correspond to two rhyolithic metaporphyries (samples A-08-1, A-08-2) and to an orthogneiss (sample A-08-5)

(Fig. 2). Samples A-08-1 and A-08-2 are white – orange aphanitic massive rocks with discontinuous green to grey coloured thin foliated layers. They are mainly constituted by quartz and minor feldspar porphyroclasts (1-5mm) that are prominent in a fine-grained groundmass (0.02-0.05mm) composed of quartz, altered feldspar and phyllosilicates (muscovite and scarce chlorite). The phyllosilicates define an anastomosing foliation that wraps the porphyroclasts. Quartz outlines are rounded with deep embayments characteristic of magmatic corrosion. The field relations together with the compositional and textural features of these rocks allow us to interpret them as former hypabissal or subvolcanic rocks, probably granitic porphyries.

Sample A-08-5 is an augen orthogneiss of granitic composition made up of quartz, microcline, plagioclase, biotite and small amounts of muscovite and opaque ore. Biotite and muscovite define a coarse discontinuous foliation separating quartz-feldspar layers, 2-3mm thick. Quartz constitutes the groundmass and shows both undulose extinction and subgrains. It displays a relatively uniform grain size of 0.4mm. Microcline and plagioclase constitute porphyroclasts that range from 1-4cm. Microcline is perthitic and exhibits tartan twinning owing to deformation.

Zircons from the three samples were isolated using gravimetric and magnetic techniques. About 40 zircon grains per sample were handpicked under a binocular microscope. They were selected from the most idiomorphic crystals to avoid all possibility of inheritance. The preferred zircons were mounted in epoxy resin together with some chips of zircon standard R33 (Black et al., 2004). Prior to isotopic analysis, the zircons were imaged with transmitted and reflected light on a petrographic microscope, and with cathodoluminescence on a JEOL JSM 5600 electron microscope housed at SUMAC (Stanford-US Geological Survey micro analysis centre). After the analysis, secondary electron images were taken to locate the exact position of the spots.

Zircon crystals from sample A-08-1 may be colourless, pale yellow or light purple and may contain few inclusions. Mineral habit is variable, commonly plain prisms with differently shaped pyramid terminations and lengthto-breadth ratios between 1:3 and 1:5. In some cases, the prisms are composite, resulting in stubbier zircons (aspect ratios of 1:1 or 1:2). Broken and moderately rounded grains are common irrespective of their habit. Under cathodoluminescence, they exhibit clear corerim structures with abundant inherited cores mantled by magmatic oscillatory zones (Fig. 3). The zircon yield from sample A-08-2 was poor, less than a hundred grains extracted from ~20 kg of rock, compared with the previous sample. Zircons are mainly brownish and practically free of inclusions. The most frequent habits are dipyramidal prisms and equant grains due to the presence of composite faces (Fig. 3). Cathodoluminescence reveals a luminescent oscillatory zoning in most grains commonly surrounded by non-luminescent rims. The sharp limit between areas with different luminescence suggests that the rims are magmatic rather than metamorphic in origin. Xenocryst cores are rare. The orthogneiss (sample A-08-5) provided the most abundant zircon yield. Zircon grains can be colourless or coloured in different yellow tones with few inclusions. The most common habit is dipyramidal prisms with aspect ratios between 1:3 and 1:5, but more complex habits or rounded grains can also be found. Under cathodoluminescence, zircons display broad oscillatory zones, typical of magmatic environments (Fig. 3).

U-Th-Pb analyses of zircon were conducted using the Bay SHRIMP-RG (Sensitive High-Resolution Ion Microprobe - Reverse Geometry). The analytical procedure followed for zircon dating is described elsewhere (e.g., Premo et al., 2008). The concentration of U was calibrated with zircon standard CZ3 (550ppm U, Pidgeon et al., 1995), and isotopic compositions were calibrated against R33 (419 Ma, Black et al., 2004) which was analyzed every fourth analysis. Squid and Isoplot software (Ludwig, 2002, 2003) were used for data reduction following



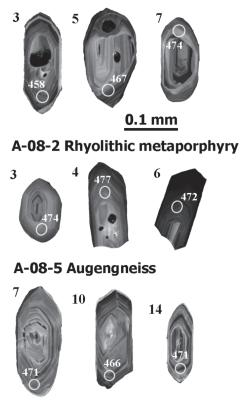


FIGURE 3 | Cathodoluminescence images for selected zircons.

the methods described by Williams (1997) and Ireland and Williams (2003). Ages are based on ²⁰⁶Pb/²³⁸U ratios corrected from common Pb using the ²⁰⁷Pb method. Analytical results are presented in Table 1 and plotted in Figure 4.

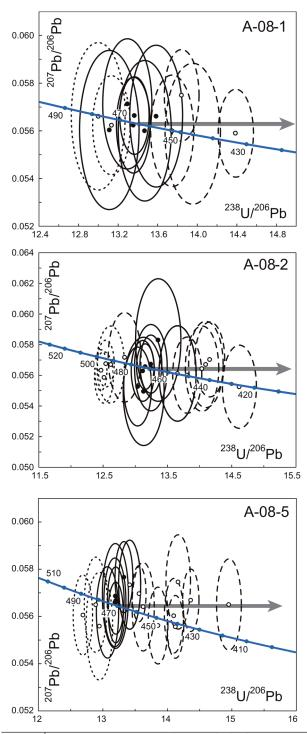


FIGURE 4 Tera-Wasserburg plot showing the distribution of SHRIMP zircon analyses for samples A-08-1, A-08-2 and A-08-5. Dashed and dotted ellipses represent analyses not considered for the mean age calculation. Grey arrows indicate modern Pb-loss track. Error ellipses are $\pm 2\sigma$.

TABLE 1 | SHRIMP U-Th-Pb zircon data of the samples from the Albera massif

						²⁰⁷ Pb corrected		Uncorrected ratios		²⁰⁴ Pb corrected ratios	
Spot number and description		Common ²⁰⁶ Pb (%)	U (ppm)	Th (ppm)	Th/U	²⁰⁶ Pb/ ²³⁸ U age	²⁰⁶ Pb*/ ²³⁸ U	²³⁸ U/ ²⁰⁶ Pb	²⁰⁷ Pb/ ²⁰⁶ Pb	²³⁸ U/ ²⁰⁶ Pb*	²⁰⁷ Pb*/ ²⁰⁶ Pb*
		ic metaporpl			171, 469	94026, 118					
1	om	0.05	562	63	0.11	433.0 ± 2.2	0.0695 ± 0.0004	14.39 ± 0.5	0.0559 ± 1.3	14.40 ± 0.5	0.0551 ± 1.5
2	om	0.20	524	259	0.51	448.9 ± 2.3	0.0721 ± 0.0004	13.84 ± 0.5	0.0575 ± 1.4	13.84 ± 0.5	0.0575 ± 1.4
3	om	0.06	221	51	0.24	457.7 ± 3.6	0.0736 ± 0.0006	13.58 ± 0.8	0.0566 ± 2.1	13.58 ± 0.8	0.0566 ± 2.1
4	om	0.04	696	62	0.09	465.0 ± 2.1	0.0748 ± 0.0003	13.36 ± 0.5	0.0566 ± 1.2	13.38 ± 0.5	0.0557 ± 1.4
5	om	0.09	231	20	0.09	467.2 ± 3.5	0.0752 ± 0.0006	13.29 ± 0.8	0.0571 ± 2.0	13.29 ± 0.8	0.0571 ± 2.0
6	om	-0.03	168	71	0.43	461.9 ± 3.7	0.0743 ± 0.0006	13.47 ± 0.8	0.0560 ± 2.1	13.47 ± 0.8	0.0560 ± 2.1
7	om	-0.06	126	25	0.21	474.1 ± 4.4	0.0763 ± 0.0007	13.11 ± 0.9	0.0560 ± 2.4	13.11 ± 0.9	0.0560 ± 2.4
8	om	0.00	162	70	0.45	477.8 ± 4.1	0.0769 ± 0.0007	13.00 ± 0.9	0.0566 ± 2.2	13.09 ± 0.9	0.0512 ± 4.5
9	om	-0.01	397	136	0.35	465.6 ± 2.4	0.0749 ± 0.0004	13.35 ± 0.5	0.0562 ± 1.5	13.36 ± 0.5	0.0560 ± 1.5
10	om	0.00	167	60	0.37	446.2 ± 3.6	0.0717 ± 0.0006	13.95 ± 0.8	0.0559 ± 2.2	13.95 ± 0.8	0.0559 ± 2.2
11	om	0.00	274	137	0.52	452.7 ± 2.9	0.0728 ± 0.0005	13.74 ± 0.6	0.0560 ± 1.7	13.75 ± 0.6	0.0556 ± 1.8
12	om	-0.04	323	61	0.20	473.3 ± 2.8	0.0762 ± 0.0005	13.13 ± 0.6	0.0562 ± 1.5	13.14 ± 0.6	0.0557 ± 1.6
A-08-02.		ic metaporpl									
1	om	0.08	203	83	0.42	443.3 ± 3.3	0.0712 ± 0.0006	14.03 ± 0.8	0.0564 ± 2.0	14.05 ± 0.8	0.0558 ± 2.2
2	om	0.01	250	107	0.44	450.8 ± 3.0	0.0724 ± 0.0005	13.80 ± 0.7	0.0560 ± 1.8	13.81 ± 0.7	0.0555 ± 1.9
3	om	-0.20	110	45	0.43	474.2 ± 4.7	0.0763 ± 0.0008	13.13 ± 1.0	0.0550 ± 2.6	13.13 ± 1.0	0.0550 ± 2.6
4	om	-0.17	246	96	0.40	477.2 ± 3.2	0.0768 ± 0.0005	13.04 ± 0.7	0.0553 ± 1.9	13.05 ± 0.7	0.0546 ± 2.0
5	om	0.04	401	107	0.27	469.2 ± 2.5	0.0755 ± 0.0004	13.24 ± 0.5	0.0567 ± 1.4	13.24 ± 0.5	0.0567 ± 1.4
6	om	0.01	660	136	0.21	472.3 ± 2.0	0.0760 ± 0.0003	13.15 ± 0.4	0.0566 ± 1.1	13.15 ± 0.4	0.0566 ± 1.1
7	om	-0.04	249	70	0.29	491.8 ± 3.4	0.0793 ± 0.0006	12.62 ± 0.7	0.0567 ± 1.8	12.63 ± 0.7	0.0562 ± 1.9
8	om	-0.10	1308	168	0.13	497.9 ± 1.5	0.0803 ± 0.0003	12.47 ± 0.3	0.0563 ± 1.0	12.47 ± 0.3	0.0561 ± 1.0
9	om	-0.03	365	86	0.24	473.8 ± 2.6	0.0763 ± 0.0004	13.11 ± 0.6	0.0563 ± 1.4	13.11 ± 0.6	0.0563 ± 1.4
10	om	0.01	186	82	0.45	469.3 ± 3.6	0.0755 ± 0.0006	13.24 ± 0.8	0.0565 ± 2.0	13.24 ± 0.8	0.0565 ± 2.0
11	om	-0.16	522	145	0.29	496.3 ± 2.3	0.0800 ± 0.0004	12.51 ± 0.5	0.0559 ± 1.2	12.51 ± 0.5	0.0559 ± 1.2
12	om	0.25	118	41	0.35	464.4 ± 5.0	0.0747 ± 0.0008	13.35 ± 1.1	0.0583 ± 2.8	13.35 ± 1.1	0.0583 ± 2.8
13	om	0.01	147	53	0.37	455.6 ± 3.9	0.0732 ± 0.0006	13.66 ± 0.9	0.0561 ± 2.3	13.66 ± 0.9	0.0561 ± 2.3
14	om	0.17	252	89	0.36	439.3 ± 2.9	0.0705 ± 0.0005	14.16 ± 0.7	0.0570 ± 1.8	14.17 ± 0.7	0.0561 ± 2.0
15	om	0.05	183	64	0.36	483.5 ± 3.9	0.0779 ± 0.0006	12.83 ± 0.8	0.0572 ± 2.1	12.83 ± 0.8	0.0572 ± 2.1
16	om	-0.04	622	120	0.20	494.7 ± 2.1	0.0798 ± 0.0004	12.54 ± 0.4	0.0568 ± 1.1	12.54 ± 0.4	0.0568 ± 1.1
17	om	-0.01	205	74	0.37	426.7 ± 3.2	0.0684 ± 0.0005	14.61 ± 0.7	0.0553 ± 2.0	14.64 ± 0.7	0.0538 ± 2.4
18	om	0.12	182	68	0.39	441.4 ± 3.4	0.0709 ± 0.0006	14.09 ± 0.8	0.0567 ± 2.0	14.11 ± 0.8	0.0561 ± 2.2
A-08-05.	:Orthogn	eiss. UTM: 4		470710	- /						
1	om	0.14	1110	85	0.08	433.3 ± 1.6	0.0695 ± 0.0003	14.36 ± 0.4	0.0567 ± 0.9	14.36 ± 0.4	0.0567 ± 0.9
2	om	0.10	1292	120	0.10	458.2 ± 1.5	0.0737 ± 0.0003	13.56 ± 0.3	0.0570 ± 0.9	13.56 ± 0.3	0.0570 ± 0.9
3	om	-0.14	344	45	0.14	480.3 ± 3.1	0.0774 ± 0.0005	12.95 ± 0.6	0.0556 ± 1.7	12.95 ± 0.6	0.0556 ± 1.7
4	om	0.04	790	67	0.09	441.6 ± 1.9	0.0709 ± 0.0003	14.10 ± 0.4	0.0560 ± 1.1	14.10 ± 0.4	0.0560 ± 1.1
5	om	1.32	1158	45	0.04	437.3 ± 1.6	0.0702 ± 0.0003	14.06 ± 0.4	0.0663 ± 0.9	14.24 ± 0.4	0.0559 ± 2.4
6	om	-0.03	470	40	0.09	481.9 ± 2.7	0.0776 ± 0.0005	12.89 ± 0.6	0.0565 ± 1.5	12.89 ± 0.6	0.0562 ± 1.5
7	om	0.01	526	37	0.07	471.1 ± 2.5	0.0758 ± 0.0004	13.19 ± 0.5	0.0566 ± 1.4	13.19 ± 0.5	0.0563 ± 1.4
8	om	0.22	474	56	0.12	438.8 ± 2.4	0.0704 ± 0.0004	14.17 ± 0.5	0.0575 ± 1.4	14.17 ± 0.5	0.0575 ± 1.4
9	om	-0.02	1075	72	0.07	441.1 ± 1.6	0.0708 ± 0.0003	14.12 ± 0.4	0.0556 ± 1.0	14.12 ± 0.4	0.0559 ± 1.0
10	om	0.16	811	90	0.11	465.7 ± 1.9	0.0749 ± 0.0003	13.33 ± 0.4	0.0577 ± 1.1	13.33 ± 0.4	0.0577 ± 1.1
11	om	0.05	363	42	0.12	470.8 ± 2.9	0.0758 ± 0.0005	13.19 ± 0.6	0.0569 ± 1.6	13.19 ± 0.6	0.0569 ± 1.6
12	om	0.17	556	22	0.04	416.7 ± 2.2	0.0668 ± 0.0004	14.95 ± 0.5	0.0565 ± 1.4	14.95 ± 0.5	0.0565 ± 1.4
13	om	-0.04	557	46	0.09	449.4 ± 2.0	0.0722 ± 0.0003	13.85 ± 0.5	0.0556 ± 1.2	13.86 ± 0.5	0.0550 ± 1.3
14	om	-0.04	805	56	0.07	470.9 ± 1.7	0.0758 ± 0.0003	13.20 ± 0.4	0.0562 ± 0.9	13.20 ± 0.4	0.0562 ± 0.9
15	om	0.13	424	58	0.14	462.9 ± 2.4	0.0744 ± 0.0004	13.41 ± 0.5	0.0573 ± 1.3	13.41 ± 0.5	0.0573 ± 1.3
16	om	-0.11	560	40	0.07	489.5 ± 2.3	0.0789 ± 0.0004	12.69 ± 0.5	0.0561 ± 1.2	12.69 ± 0.5	0.0561 ± 1.2
17	om	-0.05	394	30	0.08	475.4 ± 2.5	0.0765 ± 0.0004	13.07 ± 0.5	0.0562 ± 1.4	13.05 ± 0.5	0.0574 ± 1.7
18	om	0.04	425	33	0.08	456.4 ± 2.4	0.0734 ± 0.0004	13.62 ± 0.5	0.0564 ± 1.4	13.63 ± 0.5	0.0561 ± 1.4
19	om	0.03	662	43	0.07	470.6 ± 1.9	0.0757 ± 0.0003	13.20 ± 0.4	0.0567 ± 1.0	13.20 ± 0.4	0.0563 ± 1.1

All errors are 1s.

Zircon description: om=oscillatory magmatic.

Bold ages used to obtain the mean age.

U-Pb results

Twelve zircon grains from sample A-08-1 were analyzed, using cathodoluminescence images to target oscillatory zones that were considered as magmatic in ori-gin. Xenocryst cores were avoided whenever possible. Six analyses generated a mean age of 465.0 ± 4.3 Ma (Fig. 4) with a mean square of weighted deviates (MSWD) of 1.9. This age is interpreted as the crystallization age of the igneous protolith. In sample A-08-2, eighteen zircons were analyzed in magmatic areas with oscillatory zoning using cathodoluminescence images to avoid non-luminescent rims. Seven analyses yielded a mean age of 472.0 ± 3.0 Ma, MSWD=1.3 (Fig. 4). In the orthogneiss (sample A-08-5) nineteen analyses were obtained from magmatic areas with a mean age of 470.4 ± 3.1 Ma (Fig. 4). The MSWD=2.0 was calculated by pooling together six analyses and was interpreted as the crystallization age of the igneous protolith.

DISCUSSION AND CONCLUSIONS

New geochronological data on the Albera massif furnish evidence of a well defined Early-Mid Ordovician magmatic event that brought about the intrusion of granitic bodies (ca. 470Ma) and acid subvolcanic porphyritic dykes (465-472Ma) into the pre-Upper Ordovician sequence. These ages range within error to the Floian, Dapigian and the lower part of the Darriwilian, which are roughly equivalent to the Arenig in the British regional series division (see Finney, 2005). The ages also fit in well, within error, with those obtained for the protoliths of other Pyrenean orthogneisses: Canigó gneiss (467±7 to 477±4Ma, Cocherie et al., 2005) Roc de Frausa gneiss (476±5Ma, Castiñeiras et al., 2008a) and Aston and Hospitalet gneisses (470±6Ma and 472±2Ma, Denele et al., 2009). Late Cambrian/Early Ordovician ages are also frequent in the gneisses of the Iberian Massif (Guadarrama orthogneiss: 470 to 480 Ma, Vialette et al., 1987; Cardoso gneiss: 480±2Ma, La Morcuera gneiss: 477±4Ma, Valverde-Vaquero and Dunning, 2000; Miranda do Douro gneiss: 483±3Ma, Bea et al., 2006 and 496±3Ma, Zeck et al., 2007; Sotosalbos anatectic gneiss: 465 to 480Ma, Castiñeiras et al., 2008b, among others) However, it should be noted that the magmatic episode recognized in the Pyrenees encompasses a shorter period (10Ma) and that no evidence of Late Cambrian or Early Tremadocian magmatic activity has been recorded. Thus, the igneous activity related to the Cambrian rifting episode, widespread in the Iberian Massif (Simancas et al., 2004) and in other European Variscan massifs (Linnemann et al., 2007), has not been recognized in the Pyrenees.

The intrusive bodies located in the middle and upper parts of the successions can be regarded as the subvolcanic equivalent of the large granitic body coevally emplaced in the lower part of the succession. It should be stressed that the Albera massif is the only Pyrenean massif that has preserved shallow depth intrusive porphyries of Ordovician age to date. On the other hand, rhyolitic and rhyodacitic volcanic rocks and crystal-tuff porphyroids of Early Ordovician age occur in the Iberian massif (Ollo de Sapo and related facies: 480±2Ma, Valverde-Vaquero and Dunning, 2000) and in Sardinia (Lula porhyroid: 474±13 Ma, Helbing and Tiepolo, 2005; metarhyolite and metadacite: 491.7±3.5 Ma to 479.9±2.1 Ma, Oggiano et al., 2009). According to the age obtained for these subvolcanic rocks, Early Ordovician (older than 472Ma) is the youngest age that can be assigned to the Upper series of the Albera massif.

Our data confirm present day interpretations that consider the protoliths of all the orthogneisses to be intrusive and not part of an eroded Cadomian basement. Thus, the boundary between the gneisses and the overlying metasediments does not represent the basement-cover boundary that corresponds to the Upper Proterozoic – Cambrian boundary. Although further research and geochronological work is needed to assess the age of the pre-Upper Ordovician sequence (Vilà, 2003) the base of the Cambrian is probably located close to the top of the so-called Black Series of the Albera Massif (Vilà, 2003) or at the base of the Upper series in the Cap de Creus and Albera Massifs (see discussion in Castiñeiras et al., 2008a).

ACKNOWLEDGMENTS

This work was supported by the Spanish Commission for Science and Technology, project CGL-2007-66857CO2-02 and the Consolider-Ingenio 2010 programme, under CSD2006-00041 "Topoiberia". We wish to thank the SUMAC staff at Stanford University, especially Joe Wooden and Ariel Strickland for their help in operating the SHRIMP instrument and in interpreting the results. The stay of P. Castiñeiras at the SUMAC facility was funded by a *Profesores UCM en el extranjero* travel aid. This manuscript was improved thanks to the revision of B. Laumonier and F. Bea. George von Knorring revised the English of the manuscript.

REFERENCES

- Autran, A., Fonteilles, F, Guitard, G., 1966. Discordance du Paléozoïque inférieur métamorphique sur un socle gneissique antéhercynien dans le massif des Albères (Pyrénées orientales). Comptes Rendus Académie Sciences Paris, 263 (SD), 317-320.
- Autran, A., Fonteilles, F, Guitard, G., 1970. Rélations entre les intrusions de granitoïdes, l'anatéxie et le métamorphisme régional considérées principalment du point de vue du rôle de l'eau: cas de la chaine hercynienne des Pyrénées Orientales. Bulletin Société Géologique France, serie 7, 12, 673-731.
- Autran, A., Guitard, G., 1969. Mise en évidence de nappes hercyniennes de style penninique dans la série métamorphique du massif du Roc de France (Pyrénées orientales): Liaison avec la nappe du Canigou. Comptes Rendus Académie Sciences Paris, 269, 2479-2499.
- Barbey, P., Cheilletz, A., Laumonier, B., 2001. The Canigou orthogneisses (Eastern Pyrenees, France, Spain): an Early Ordovician rapakivi laccolith and its contact aureole. Comptes Rendus Académie Sciences Paris, 332, 129-136.
- Bea, F., Montero, P., Talavera, C., Zinger, T., 2006. A revised Ordovician age for the Miranda do Douro orthogneiss, Portugal. Zircon U-Pb ion-microprobe and LA-ICPMS dating. Geologica Acta, 4, 395-401.
- Black, L.P., Kamo, S.L., Allen, C.M., Davis, D.W., Aleinikoff, J.N., Valley, J.W., Mundil, R., Campbell, I.H., Korsch, R.J., Williams, I.S., Foudoulis, C., 2004. Improved ²⁰⁶Pb/²³⁸U microprobe geochronology by the monitoring of a traceelement-related matrix effect, SHRIMP, ID-TIMS, ELA-ICP-MS and oxygen isotope documentation for a series of zircon standards. Chemical Geology, 205, 115-140.
- Castiñeiras, P., Navidad, M., Liesa, M., Carreras, J. Casas, J.M., 2008a. U–Pb zircon ages (SHRIMP) for Cadomian and Early Ordovician magmatism in the Eastern Pyrenees: New insights into the pre-Variscan evolution of the northern Gondwana margin. Tectonophysics, 461, 228-239.
- Castiñeiras, P., Villaseca, C., Barbero, L., Martín Romera, C., 2008b. SHRIMP U-Pb zircon dating of anatexis in high-grade

migmatite complexes of Central Spain: implications in the Hercynian evolution of Central Iberia. International Journal of Earth Sciences, 97, 35-50.

- Cavet, P., 1957. Le Paléozoïque de la zone axiale des Pyrénées orientales françaises entre le Roussillon et l'Andorre. Bulletin Service Carte Géologique France, LV, 254, 216pp.
- Cirés, J., Morales, V., Liesa, M., Carreras, J., Carreras, J., Escuer, J., Pujadas, J.,1994. Mapa geológico de España. Scale 1:50.000, 2nd series, nº 220, La Jonquera. Madrid, Instituto Tecnológico Geominero de España 53pp, 1 folded map.
- Cocherie, A., Baudin, Th., Autran, A., Guerra, C., Fanning, C.M., Laumonier, B., 2005. U-Pb zircon (ID-TIMS and SHRIMP) evidence for the Early Ordovician intrusion of metagranites in the late Proterozoic Canaveilles Group of the Pyrenees and the Montagne Noire (France). Bulletin Societé Géologique de France, 176, 269-282.
- Cocherie, A. 1985 Interaction manteau-croûte: son rôle dans la genèse d'associations plutoniques calco-alcalines, contraintes geochimiques (élements en traces et isotopes du stronium et de l'oxygène). Doctoral Thesis. Université de Rennes, Bulletin Recherche Géologique et Miniére, 90, 246pp.
- Debon, F., Enrique, P., Autran, A., 1995. Magmatisme Hercynien. In: Barnolas, A., Chiron, J.C. (eds.). Synthèse géologique et géophysique des Pyrénées. Edition Edition Bureau de Recherches Géologiques et Minières (France) - Instituto Tecnológico y Geominero de España (BRGM-ITGE), 1, 361-499.
- Deloule, E., Alexandrov, P., Cheilletz, A., Laumonier, B., Barbey, P., 2002. In-situ U-Pb zircon ages for Early Ordovician magmatism in the eastern Pyrenees, France: the Canigou orthogneisses. International Journal of Earth Sciences, 91, 398-405.
- Denele, Y., Barbey, P., Deloule, E., Pelleter, E., Olivier, Ph., Gleizes, G., 2009. Middle Ordovician U-Pb age of the Aston and Hospitalet orthogneissic laccoliths: their role in the Variscan evolution of the Pyrenees. Bulletin Societé Géologique de France, 180, 209-21.
- Finney, S., 2005. Global Series and Stages for the Ordovician System. A progress Report. Geologica Acta, 3, 309-316.
- Fontboté, J.M., 1949. Nuevos datos geológicos sobre la cuenca alta del Ter. Anales del Instituto de Estudios Gerundenses, IV, 57pp.
- Guitard, G., 1970. Le metamorphisme hercynien mésozonal et les gneiss oeillés du massif du Canigou (Pyrénées Orientales). Mémoires Bureau de Recherches Géologiques et Minières (France) (BRGM), 63, 353pp.
- Guitard, G., Laumonier, B., Autran, A., Bandet, Y., Berger, G.M., 1998. Notice explicative, Carte géologique France (1:50.000), feuille Prades (1095). Orléans, Mémoires Bureau de Recherches Géologiques et Minières (France) (BRGM), 198pp.
- Helbing, H., Tiepolo, M., 2005. Age determination of Ordovician magmatism in NE Sardinia and its bearing on Variscan basement evolution. Journal Geological Society London, 162, 689-700.
- Ireland, T.R., Williams, I.S., 2003. Considerations in zircon geochronology by SIMS. In: Hanchar, J.M., Hoskin, P.W.O.

(eds.). Zircon. Mineralogical Society of America, Washington. Reviews in Mineralogy and Geochemistry, 53, 215-241.

- Jäger, E., Zwart, H.J., 1968. Rb-Sr age determinations of some gneiss and granites of the Aston-Hospitalet massif (Pyrenees). Geologie en Mijnbouw, 47, 5, 249-358.
- Laumonier, B., 1988. Les groupes de Canaveilles et de Jujols («Paléozoïque inférieur») des Pyrénées orientales. Arguments en faveur de l'âge essentiellement cambrien de ces séries. Hercynica, 4, 25-38.
- Laumonier, B., 1996 Cambro-Ordovicien. In: Barnolas, A., Chiron, J.C. (eds.). Synthèse géologique et géophysique des Pyrénées. Édition Bureau de Recherches Géologiques et Minières (France) - Instituto Tecnológico y Geominero de España (BRGM-ITGE), 1, 157-209.
- Laumonier, B., Autran, A., Barbey, P., Cheilletz, A., Baudin, Th., Cocherie, A., Guerrot, C., 2004. Conséquences de l'absence de socle cadomien sur l'âge et la signification des séries prévarisques (anté-Ordovicien supérieur) du sud de la France (Pyrénées, Montagne Noire). Bulletin Societé Géologique de France, 175, 643-655.
- Liesa, M., 1988. El metamorfisme del vessant sud del Massís del Roc de Frausa (Pirineus Orientals). Doctoral Thesis. Barcelona, Universitat de Barcelona, unpublished, 233pp.
- Liesa, M., Carreras, J., 1989. On the structure and metamorphism of the Roc de Frausa Massif (Eastern Pyrenees). Geodinamica Acta, 3, 149-161.
- Linnemann, U., Verdes, A., Drost, K. Buschmann, B., 2007. The continuum between Cadomian orogenesis and opening of the Rheic Ocean: Constraints from LA-ICP-MS U-Pb zircon datingand analysis of plate-tectonic setting (Saxo-Thuringian zone, northeastern Bohemian Massif, Germany). Geological Society of America, 423(Special Paper), 61-69.
- Ludwig, K.R., 2002. SQUID 1.02, a user's manual. Berkeley Geochronology Center Special Publication, 2, 17pp.
- Ludwig, K.R., 2003. ISOPLOT/Ex, version 3, A Geochronological Toolkit for Microsoft Excel. Berkeley Geochronology Center Special Publication, 4, 71pp.
- Majoor, F.J.M., 1988. On the age and origin of the Aston gneiss massif, Central Pyrenees. Hercynica, 4, 57-61.
- Oggiano, G.,Gaggero, L., Funedda, A., Buzzi, L., Tiepolo, M., 2009. Multiple early Paleozoic volcanic events at the northern Gondwana margin: U–Pb age evidence from the Southern Variscan branch (Sardinia, Italy). Gondwana Research, 17(1), 44-58, doi:10.1016/j.gr.2009.06.001.
- Perejón, A., Moreno Eiris, E., Abad, A., 1994. Montículos de arqueociatos y calcimicrobios del Cámbrico Inferior de Terraldes, Gerona (Pirineo Oriental, España). Boletín de la Real Sociedad Española de Historia Natural, Sección Geológica, 89, 55-95.
- Pidgeon, R.T., Furfaro, D., Kennedy, A.K., Nemchin, A.A., van Bronswjk, W., 1995. Calibration of zircon standards for the Curtin SHRIMP II. United States Geological Survey Circular, 1107, 251.
- Pin, C., Marini, F., 1993. Early Ordovician continental break-up in Variscan Europe: Nd-Sr isotope and trace element evidence

from bimodal igneous associations of the Southern Massif central, France. Lithos, 29, 177-196.

- Premo, W.R., Castiñeiras, P., Wooden, J.L., 2008. SHRIMP-RG U-Pb isotopic systematics of zircon from the Angel Lake orthogneiss, East Humboldt Range, Nevada: Is this really Archean crust? Geosphere, 4, 963-975.
- Sebastián, A., Martínez, F.J., Gil Ibarguchi, I., 1982. Petrología y geoquímica de los gneises de Queralbs-Nuria (Provincia de Gerona). Boletín Geológico y Minero, 93(6), 508-523.
- Simancas, F., Expósito, I., Azor, A., Martínez Poyatos, D., González Lodeiro, F., 2004. From the Cadomian orogenesis to the Early Paleozoic Variscan rifting in Southwest Iberia. Journal of Iberian Geology, 30, 53-71.
- Valverde-Vaquero, P., Dunning, G.R., 2000. New U-Pb ages for Early Ordovician magmatism in Central Spain. Journal of the Geological Society of London, 157, 15-26.
- Vialette, Y., Casquet, C., Fuster, J.M., Ibarrola, E., Navidad, M., Peinado, M., Villaseca, C., 1987. Geochronological study of orthogneisses from the sierra de Guadarrama (Spanish Central System). Neues Jahrbuch Fur Mineralogie. Abhandlungen, 10, 465-479.

- Vilà M., 2003. Petrogènesi i estructura hercinianes del massís de l'Albera (Pirineus orientals). Doctoral Thesis. Barcelona, Universitat de Barcelona, 394pp
- Vilà, M., Pin, C., Enrique, P., Liesa, M., 2005. Telescoping of three distinct magmatic suites in an orogenic setting: Generation of Hercynian igenous rocks of the Albera Massif (Eastern Pyrenees). Lithos, 83, 97-127.
- Vilà, M., Pin, C., Liesa, M., Enrique, P., 2007. LP-HT metamorphism in a late orogenic transpressional setting, Albera Massif, NE Iberia: implications for the geodynamic evolution of the Variscan Pyrenees. Journal of Metamorphic Geology, 25, 321-347.
- Vitrac-Michard, A., Allègre, C.J., 1975. ²³⁸U-²⁰⁶Pb, ²³⁵U-²⁰⁷Pb, systematics on Pyrenean basement. Contributions to Mineralogy and Petrology, 51, 205-212.
- Williams, I.S., 1997. U-Th-Pb geochronology by ion microprobe: not just ages but histories. Economic Geology, 7, 1-35.
- Zeck, H.P., Whitehouse, M.J., Ugidos, J.M., 2007. 496±3Ma zircon ion microprobe age for pre-Hercynian granite, Central Iberian Zone, NE Portugal (earlier claimed 618±9Ma). Geological Magazine, 144, 21-31.

Manuscript received May 2009; revision accepted April 2010; published Online October 2010.